

WAAS CH 97738 W33A	APP CRS 330°	Rwy Idg TDZE Apt Elev	4098 2414 2414
--	------------------------	-----------------------------	---

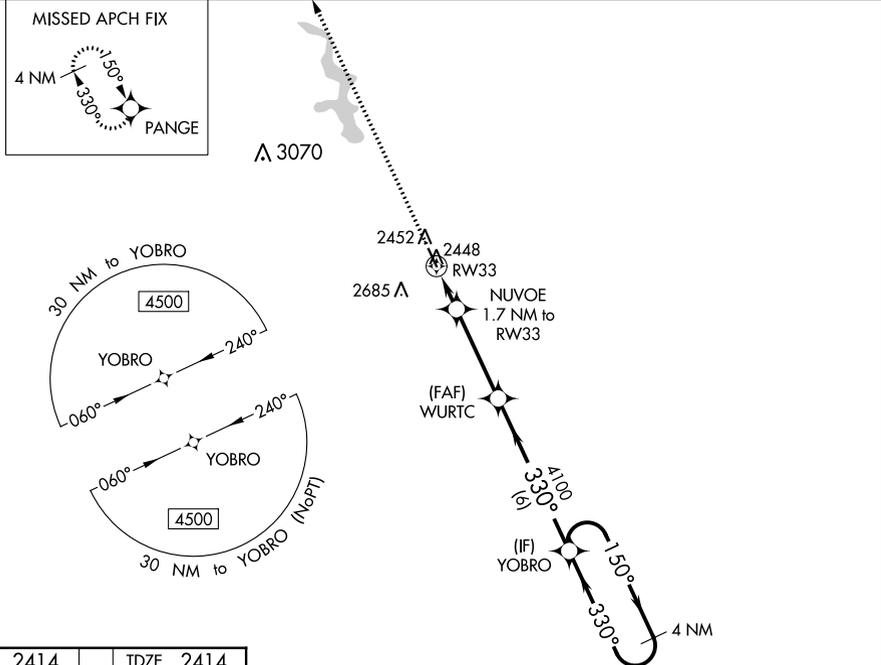
RNAV (GPS) RWY 33

CAMBRIDGE MUNI (CSB)

⚠ Baro-VNAV NA. DME/DME RNP-0.3 NA. Helicopter visibility reduction below 3/4 SM NA.
⚠ NA Use Mc Cook altimeter setting when not received, use Lexington altimeter setting and increase all LPV and LNAV/VNAV DA to 2743, increase all MDA 20 feet and Circling Cat C visibility 1/8 mile.

MISSED APPROACH:
Climb to 4900 direct PANGE and hold.

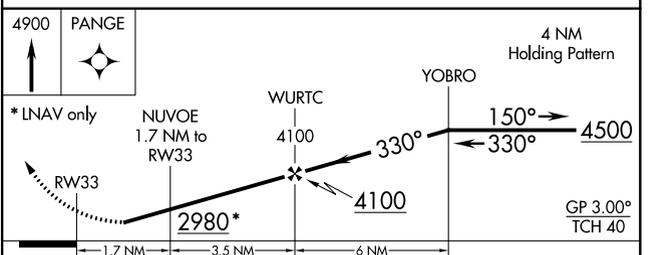
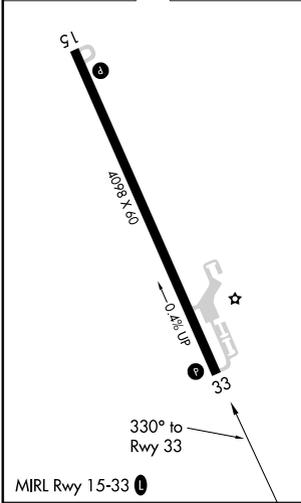
DENVER CENTER 132.7 226.675	UNICOM 122.8 (CTAF) 0
---------------------------------------	---------------------------------



NC-2, 25 FEB 2021 to 25 MAR 2021

NC-2, 25 FEB 2021 to 25 MAR 2021

ELEV 2414	TDZE 2414
------------------	------------------



CATEGORY	A	B	C	D
LPV DA	2736-1 1/8	322 (400-1 1/8)		NA
LNAV/VNAV DA	2736-1 1/8	322 (400-1 1/8)		NA
LNAV MDA	2780-1 366 (400-1)			NA
C CIRCLING	2920-1 506 (600-1)	3120-1 706 (800-1)	3120-2 706 (800-2)	NA